Maritime Safety Queensland



Beacon to Beacon Guide

Moreton Bay

Published by

Maritime Safety Queensland

© Copyright The State of Queensland (Department of Transport and Main Roads) 2022



To view a copy of this licence, visit https://creativecommons.org/licenses/by/4.o/

For commercial use terms and conditions

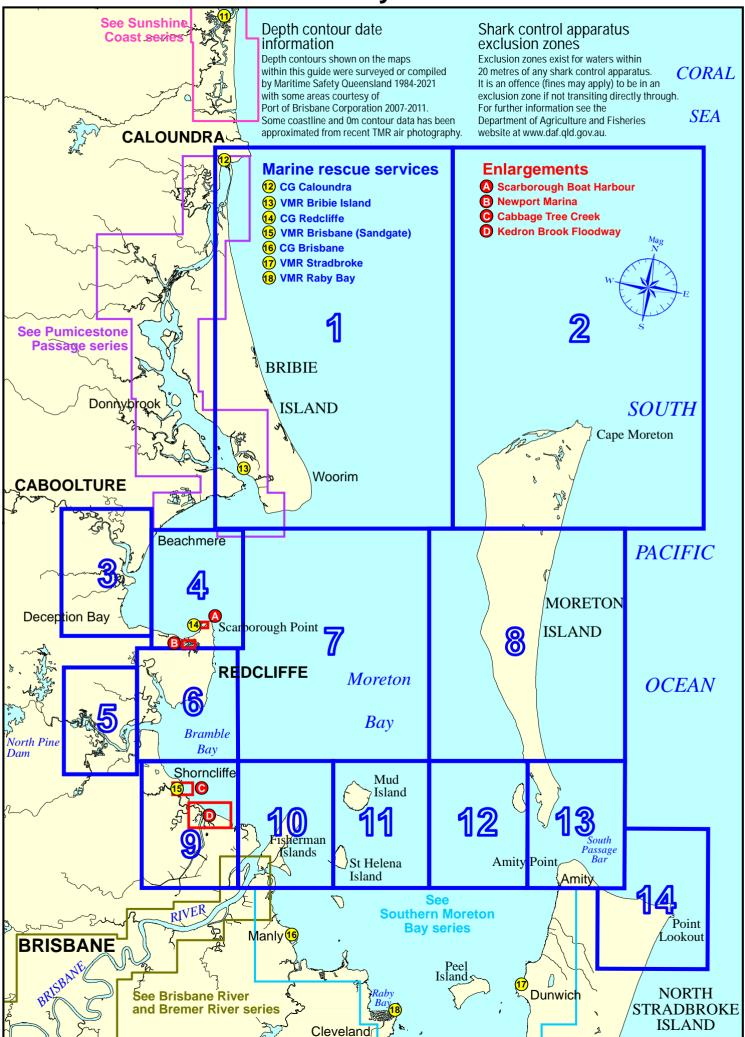
Please visit the Maritime Safety Queensland website at www.msq.qld.gov.au

'How to' use this guide

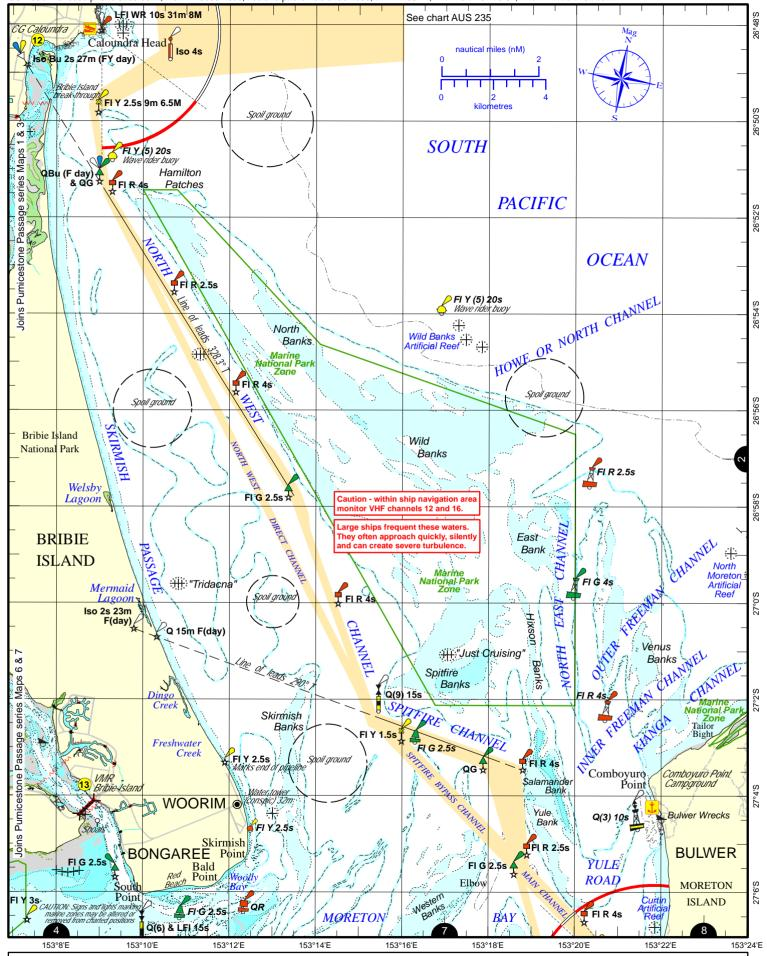
Use this Beacon to Beacon Guide with the 'How to' and legend booklet available from www.msq.qld.gov.au



Moreton Bay



CG Redcliffe: base phone 3203 5522, Mon-Fri 0600-1800, w/e and public hols 0400-2000, 27MHz 88 91, VHF 16 21 67 73 81, MF/HF 4125 2182 2524.



Always keep a proper lookout when boating.

Nautical information current to 15 September 2022

Look up and live for power and cable crossings that may not be shown on these maps due to scale or recent construction.

For depth contour date information, refer to the Key Sheet for this guide. Note that depths may change following floods.

Exercise care when travelling outside suggested navigation tracks.

© Copyright The State of Queensland 2022

Queensland Department of Transport and Main Roads - Maritime Safety Queensland.

To reproduce any map within this series, see terms and conditions at Maritime Safety Queensland's website (<u>www.msq.qld.gov.au</u>



(i)

CG Redcliffe: base phone 3203 5522, Mon-Fri 0600-1800, w/e and public hols 0400-2000, 27MHz 88 91, VHF 16 21 67 73 81, MF/HF 4125 2182 2524 See chart AUS 235 nautical miles (nM) **SOUTH** 26°50'S **PACIFIC OCEAN** HOWE OR NORTH CHANNEL Wild Banks Artificial Reef "Jennifer K FV" # FIY3s Spoil ground See chart AUS 235 Hutchison Shoal (seldom breaks) Caution - within ship navigation are monitor VHF channels 12 and 16. 26°58'S :∰: 'Crusader 11' East: Flinders Reef (Dries at half tide - always breaks) Bank North Moreton: Artificial KS) Marine
ble National Park
Zone
Historic Shipwreck 'Aarhus''
i:: Protection 29ne Public moorings available Marine National Park Zone FIY3s 鎽 "Aarhus FI G 4s Reef ::"Marietta Dal' Smith Rock Venus eymoon. Brennan Shoal |(breaks occas) Banks Q WR 25m 8M CHANNEL CHANNEL Marine National Pa Zone Marine Marine Mark North Point Heath Island Zone FI(4)20s 122m 15M Cape 27°2'S Roberts Shoal Yellow Moreton Cape Cliff _ (approx 12m depth Pat¢h Cailor White Sand Cliffs arpers Rock Brayden Beach ∭:"Bul<mark>l</mark>dog" FIR 4s Lake QG T Comboyuro Point Marine National Park Zone Jabiru Comboyuro Point Campground Salamander **MORETON** Bank Q(3)10s Marine National Yule Bulwer Wrecks Bank (||||) Park Zone **ISLAND** Spitfire Beach FI R 2.5s Blue **BULWER** Lagoo YULE FI G 2.5s Sh<mark>a</mark>llow Tempest ROAL FIY3s∯ Moreton Island National Park FIR 4s :∭:"Melanie FV" Marine National Park 153°24'E 153°26'E 153°28'E 153°30'E 153°34'E 153°32'E

Always keep a proper lookout when boating.

Nautical information current to 26 August 2021

Look up and live for power and cable crossings that may not be shown on these maps due to scale or recent construction. For depth contour date information, refer to the Key Sheet for this guide. Note that depths may change following floods.

Exercise care when travelling outside suggested navigation tracks.

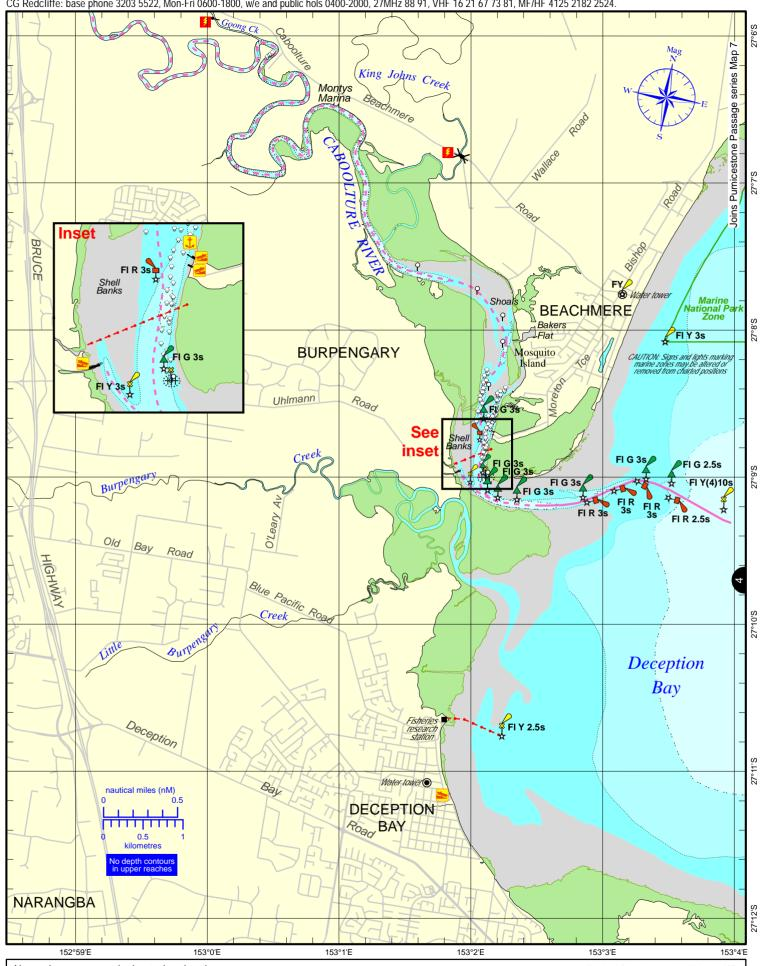
© Copyright The State of Queensland 2021

Queensland Department of Transport and Main Roads - Maritime Safety Queensland.

To reproduce any map within this series, see terms and conditions at Maritime Safety Queensland's website (www.msq.qld.gov.au)

Queensland Government

CG Redcliffe: base phone 3203 5522, Mon-Fri 0600-1800, w/e and public hols 0400-2000, 27MHz 88 91, VHF 16 21 67 73 81, MF/HF 4125 2182 2524.



Always keep a proper lookout when boating.

Nautical information current to 26 August 2021

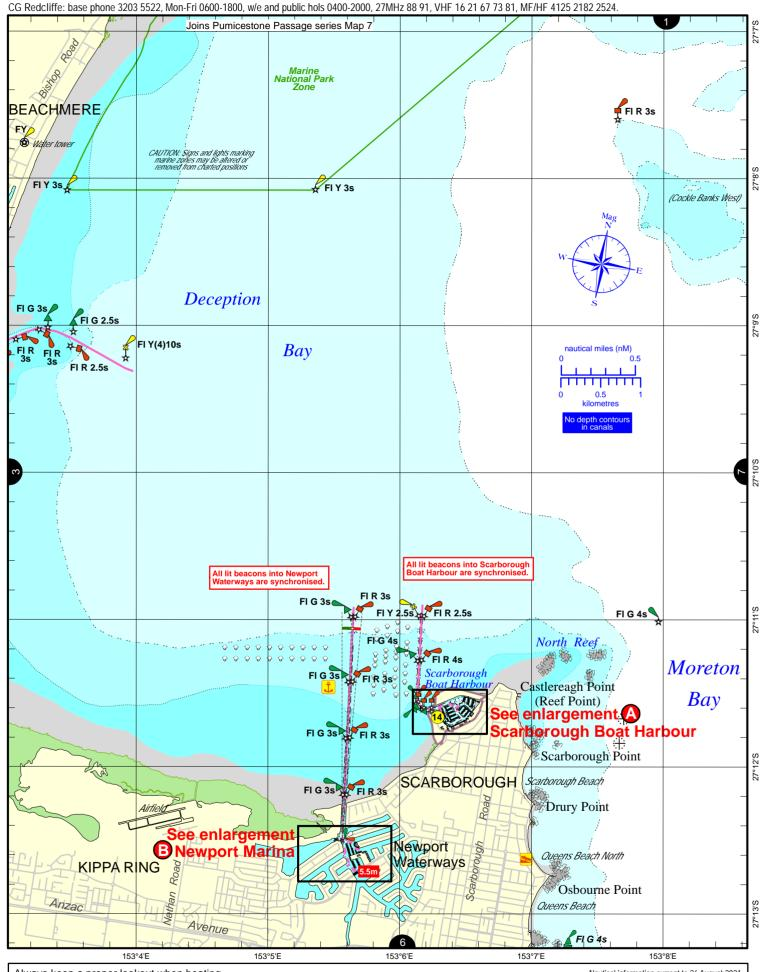
Look up and live for power and cable crossings that may not be shown on these maps due to scale or recent construction.

For depth contour date information, refer to the Key Sheet for this guide. Note that depths may change following floods.

Exercise care when travelling outside suggested navigation tracks.

© Copyright The State of Queensland 2021
Queensland Department of Transport and Main Roads - Maritime Safety Queensland.
To reproduce any map within this series, see terms and conditions at Maritime Safety Queensland's website (www.msq.qld.gov.au)





Always keep a proper lookout when boating.

Nautical information current to 26 August 2021

Look up and live for power and cable crossings that may not be shown on these maps due to scale or recent construction. For depth contour date information, refer to the Key Sheet for this guide. Note that depths may change following floods.

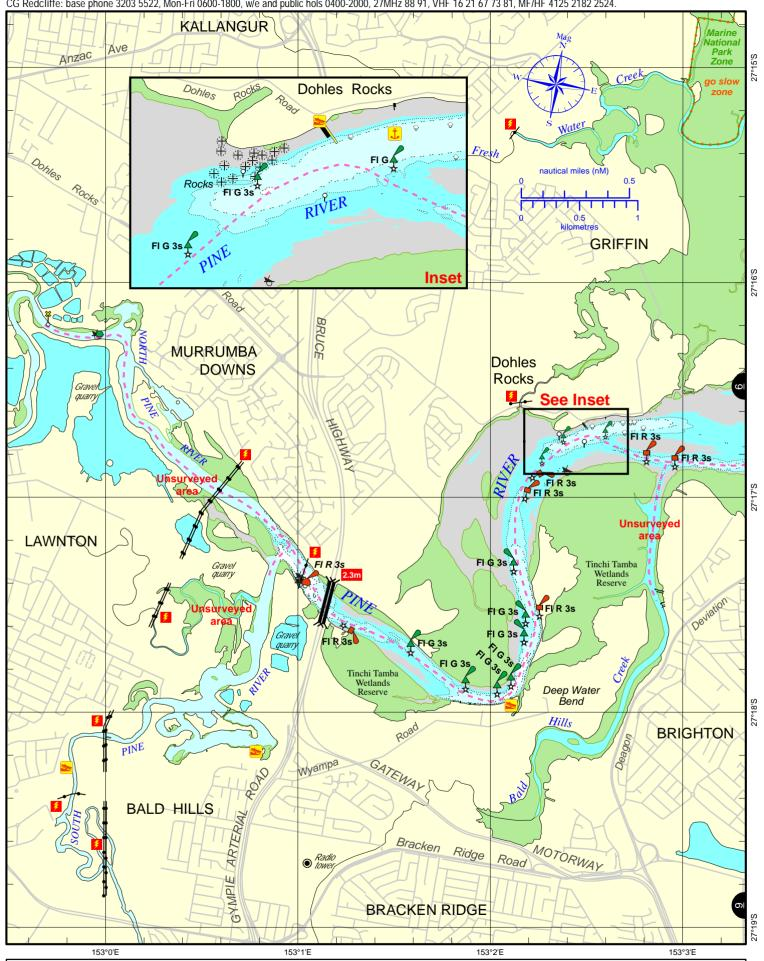
Exercise care when travelling outside suggested navigation tracks.

© Copyright The State of Queensland 2021
Queensland Department of Transport and Main Roads - Maritime Safety Queensland.
To reproduce any map within this series, see terms and conditions at Maritime Safety Queensland's website (www.msq.qld.gov.au)



•

VMR Brisbane (Sandgate): base phone 3269 8888, mobile 0428 022881,w/e and public hols 0600-1700, 27MHz 88 91, VHF 16 21 67 73 81. CG Redcliffe: base phone 3203 5522, Mon-Fri 0600-1800, w/e and public hols 0400-2000, 27MHz 88 91, VHF 16 21 67 73 81, MF/HF 4125 2182 2524.



Always keep a proper lookout when boating.

Nautical information current to 26 August 2021

Look up and live for power and cable crossings that may not be shown on these maps due to scale or recent construction.

For depth contour date information, refer to the Key Sheet for this guide. Note that depths may change following floods.

Exercise care when travelling outside suggested navigation tracks.

© Copyright The State of Queensland 2021
Queensland Department of Transport and Main Roads - Maritime Safety Queensland.
To reproduce any map within this series, see terms and conditions at Maritime Safety Queensland's website (www.msq.qld.gov.au)



VMR Brisbane (Sandgate): base phone 3269 8888, mobile 0428 022881,w/e and public hols 0600-1700, 27MHz 88 91, VHF 16 21 67 73 81. CG Redcliffe: base phone 3203 5522, Mon-Fri 0600-1800, w/e and public hols 0400-2000, 27MHz 88 91, VHF 16 21 67 73 81, MF/HF 4125 2182 2524.



Always keep a proper lookout when boating.

Nautical information current to 26 August 2021

Look up and live for power and cable crossings that may not be shown on these maps due to scale or recent construction. For depth contour date information, refer to the Key Sheet for this guide. Note that depths may change following floods.

Exercise care when travelling outside suggested navigation tracks.

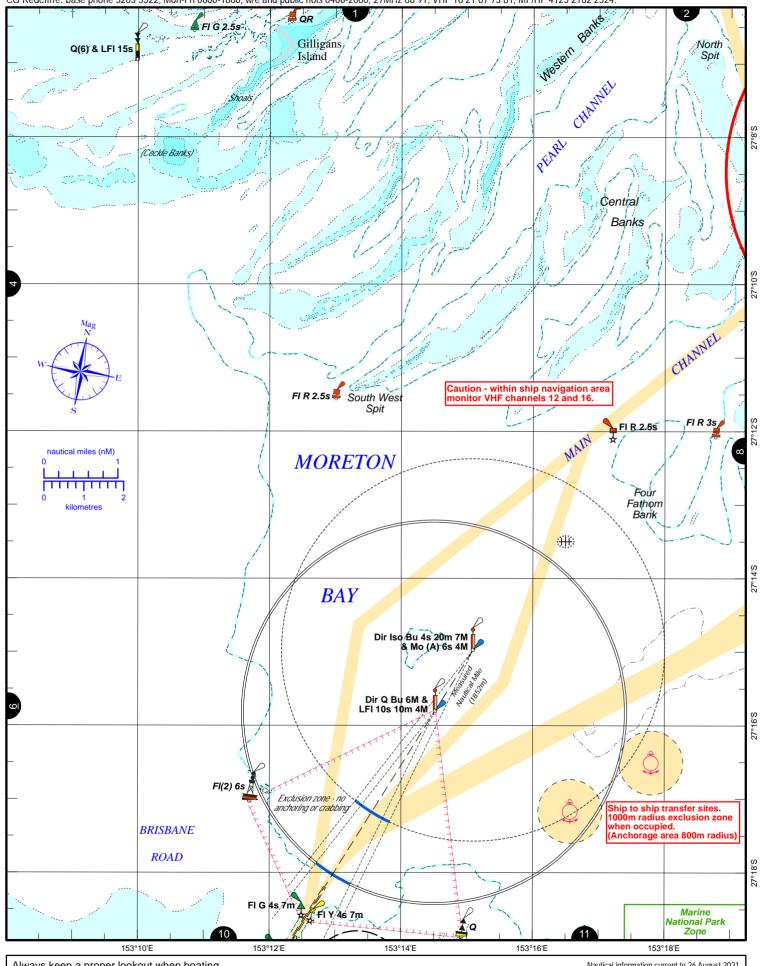
© Copyright The State of Queensland 2021

Queensland Department of Transport and Main Roads - Maritime Safety Queensland.

To reproduce any map within this series, see terms and conditions at Maritime Safety Queensland's website (www.msq.qld.gov.au)

🔊 Queensland Government

VMR Brisbane (Sandgate): base phone 3269 8888, mobile 0428 022881,w/e and public hols 0600-1700, 27MHz 88 91, VHF 16 21 67 73 81. CG Redcliffe: base phone 3203 5522, Mon-Fri 0600-1800, w/e and public hols 0400-2000, 27MHz 88 91, VHF 16 21 67 73 81, MF/HF 4125 2182 2524



Always keep a proper lookout when boating.

Nautical information current to 26 August 2021

Look up and live for power and cable crossings that may not be shown on these maps due to scale or recent construction. For depth contour date information, refer to the Key Sheet for this guide. Note that depths may change following floods.

Exercise care when travelling outside suggested navigation tracks.

© Copyright The State of Queensland 2021
Queensland Department of Transport and Main Roads - Maritime Safety Queensland.
To reproduce any map within this series, see terms and conditions at Maritime Safety Queensland's website (www.msq.qld.gov.au)

🔊 Queensland Government

VMR Brisbane (Sandgate): base phone 3269 8888, mobile 0428 022881,w/e and public hols 0600-1700, 27MHz 88 91, VHF 16 21 67 73 81. MB-8 CG Redcliffe: base phone 3203 5522, Mon-Fri 0600-1800, w/e and public hols 0400-2000, 27MHz 88 91, VHF 16 21 67 73 81, MF/HF 4125 2182 2524. CG Brisbane: base phone 3396 5911, mobile 0404 466000, w/e and public hols 0600-1800, 27MHz 88 90 91, VHF 16 21 63 67 73 81, MF/HF 2182 2524 4125 6215 8291 ₹FIR 4s 0 Cravens # Creek Wa<mark>rrajamba</mark> Artificial Ree (Min depth 11m) FI Y(4) 10s COWAN COWAN # Cherubs Cave FIX 3s Henderson Rock Breaks in heavy w Cowan Cowan Point Shark protection area VQ(3).5s Marine National Park WRG 2s 9m 10M QG 4 East Ben-ewa Camping Grounds Knoll SOUTH Swamp See Inset Q(6) & LFI 15 Eager False Middle Creek Road See chart AUS 236 Patch Eager MAIN Beach **PACIFIC** FI G 4s/ Peter Dann Beacon TANGALOOMA Ship Patch Caution - within ship navigation area monitor VHF channels 12 and 16 NOUS BE Iso Bu 70m MORETON **OCEAN** FIR 3s Tangalooma Point Middle **ISLAND** Bank: The Desert Jason Beach FI G 4s Square Patch Four Reacons |TANGALOQMA ROAD Moreton Island VQ(3) 5s (Lucinda Bay) National Park White (or Camel) Rock No anchoring, stopping or swimming within the area marked by lighted special mark buoys. Gonzales FI Y 3s Shark Spoil Spit ground FI Y 2.5s **MORETO** FI Y 2,5s go slow Rous Battery Tangalooma The Wrecks Wrecks 櫡 campground BAY ao slow FI Y 2.5s 🤯 Toompani Beach "Big" FIY3s False Slaughter Sand Hills Patch CAUTION: Signs and lights marking marine zones may be altered or removed from charted positions Gutter FIY 3s FIY 4s nset CAUTION: Signs and Tights mai marine zones may be altered removed from charted positio Koununga

> Sovereign Beach

> > 153°26'E

"Little"

Sand Hills

Always keep a proper lookout when boating.

Marine National Park

Nautical information current to 26 August 2021

153°28'E

Look up and live for power and cable crossings that may not be shown on these maps due to scale or recent construction. For depth contour date information, refer to the Key Sheet for this guide. Note that depths may change following floods.

153°24'E

FI Y 3s

Exercise care when travelling outside suggested navigation tracks.

© Copyright The State of Queensland 2021

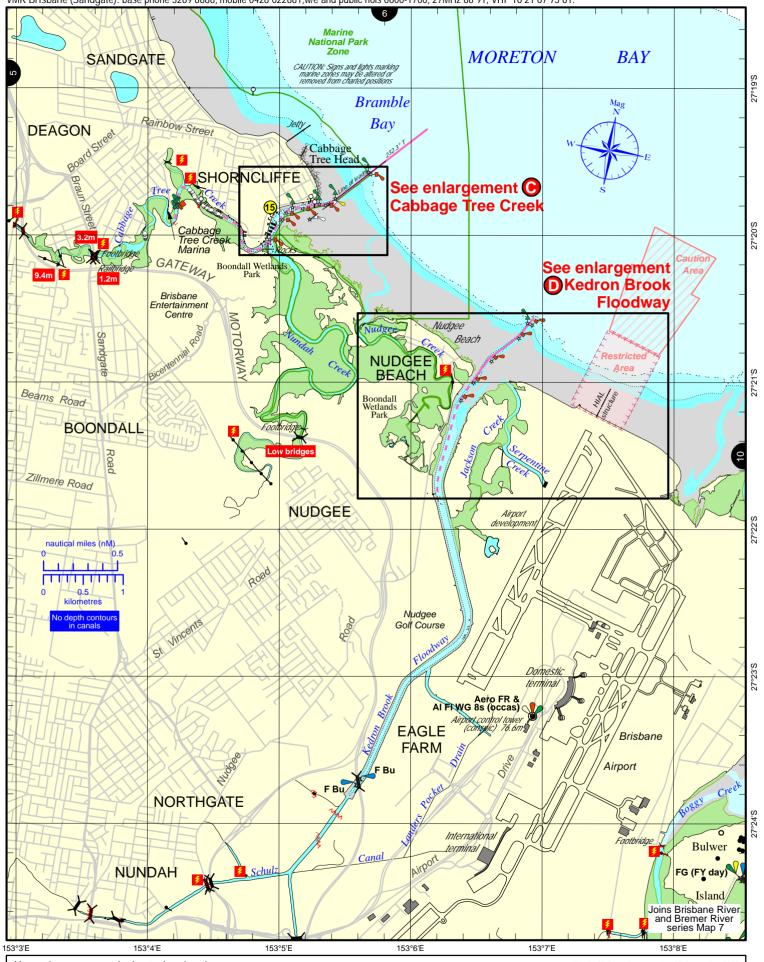
Queensland Department of Transport and Main Roads - Maritime Safety Queensland.

To reproduce any map within this series, see terms and conditions at Maritime Safety Queensland's website (www.msq.qld.gov.au)

153°22'E



VMR Brisbane (Sandgate): base phone 3269 8888, mobile 0428 022881, w/e and public hols 0600-1700, 27MHz 88 91, VHF 16 21 67 73 81



Always keep a proper lookout when boating.

Nautical information current to 15 September 2022

Look up and live for power and cable crossings that may not be shown on these maps due to scale or recent construction.

For depth contour date information, refer to the Key Sheet for this guide. Note that depths may change following floods.

Exercise care when travelling outside suggested navigation tracks.

© Copyright The State of Queensland 2022 Queensland Department of Transport and Main Roads - Maritime Safety Queensland.



VMR Brisbane (Sandgate): base phone 3269 8888, mobile 0428 022881,w/e and public hols 0600-1700, 27MHz 88 91, VHF 16 21 67 73 81.



Look up and live for power and cable crossings that may not be shown on these maps due to scale or recent construction. For depth contour date information, refer to the Key Sheet for this guide. Note that depths may change following floods.

Exercise care when travelling outside suggested navigation tracks.

© Copyright The State of Queensland 2021

Queensland Department of Transport and Main Roads - Maritime Safety Queensland.

To reproduce any map within this series, see terms and conditions at Maritime Safety Queensland's website (www.msq.qld.gov.au)



MB-11 VMR Raby Bay: base phone 3821 2244, mobile 0427 372830, 7 days 0500-2000, 27MHz 88 90, VHF 16 21 67 73 81, MF/HF 2524. VMR Brisbane (Sandgate): base phone 3269 8888, mobile 0428 022881, w/e and public hols 0600-1700, 27MHz 88 91, VHF 16 21 67 73 81. CG Brisbane: base phone 3396 5911, mobile 0404 466000, w/e and public hols 0600-1800, 27MHz 88 90 91, VHF 16 21 63 67 73 81, MF/HF 2182 2524 4125 6215 8291 Exclusion zone - no anchoring or crabbing () **Q** Jeays Reef Buoy ナナナナナナナナナナナ ボコ Q(9) 15s Q(3)10s Mud Island *MORETON* Spoil ground Marine National Park Zone 鼻 FI G 2.5s **BAY** FIR 2s FIR 4s Cattle Pay lights 12 Mic Say 70 7 FI G 2.5 ⊈FI Y 3s CAUTION: Signs and lights marking marine zones may be altered or removed from charted positions North Point (##) Radio masts (conspic) Marine FI R 2.5s Foul ground National Par Caution when trawling St Helena Island

Always keep a proper lookout when boating.

Q(6).& LFI 15s

Nautical information current to 26 August 2021

Harry Atkinson Artificial Reef

'Tiwi Pearl' 🏥

153°18'E

Look up and live for power and cable crossings that may not be shown on these maps due to scale or recent construction.

153°16'E

Joins Southern Moreton Bay series Maps 1 & 2

153°17'E

For depth contour date information, refer to the Key Sheet for this guide. Note that depths may change following floods.

Exercise care when travelling outside suggested navigation tracks.

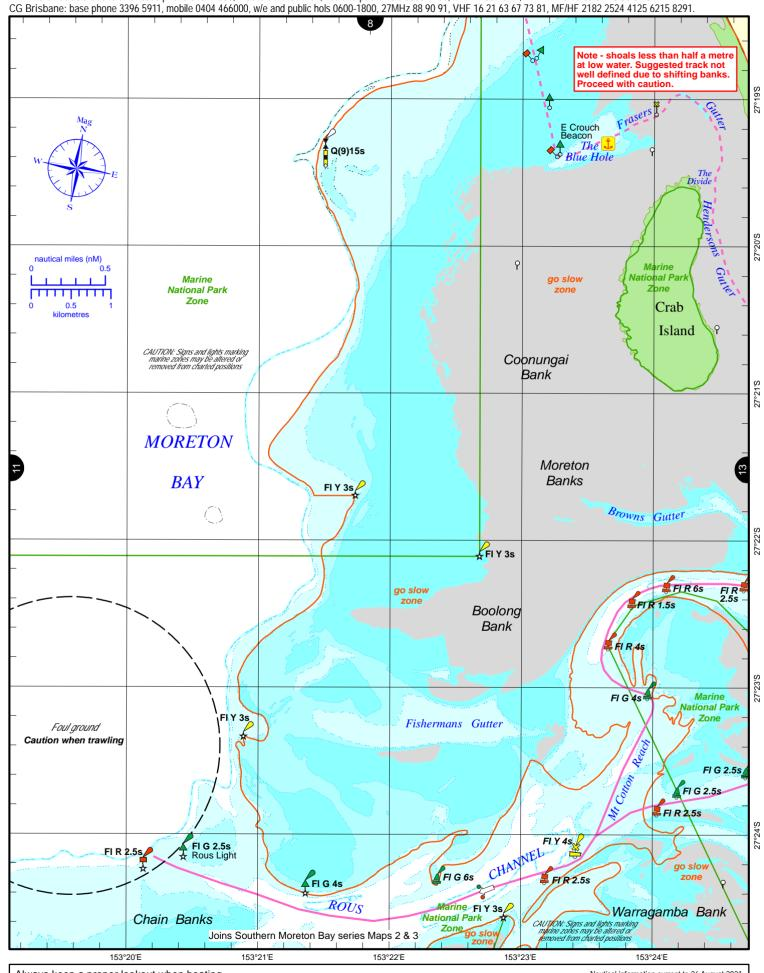
© Copyright The State of Queensland 2021
Queensland Department of Transport and Main Roads - Maritime Safety Queensland.
To reproduce any map within this series, see terms and conditions at Maritime Safety Queensland's website (www.msq.qld.gov.au)



153°19'E

VMR Raby Bay: base phone 3821 2244, mobile 0427 372830, 7 days 0500-2000, 27MHz 88 90, VHF 16 21 67 73 81, MF/HF 2524. VMR North Stradbroke Island: base phone 3409 9338, mobile 0427 694989, w/e and public hols 0600-1700, 27MHz 88 90 91, VHF 12 13 16 63 67 73 80 81 82.

MB-12



Always keep a proper lookout when boating.

Nautical information current to 26 August 2021

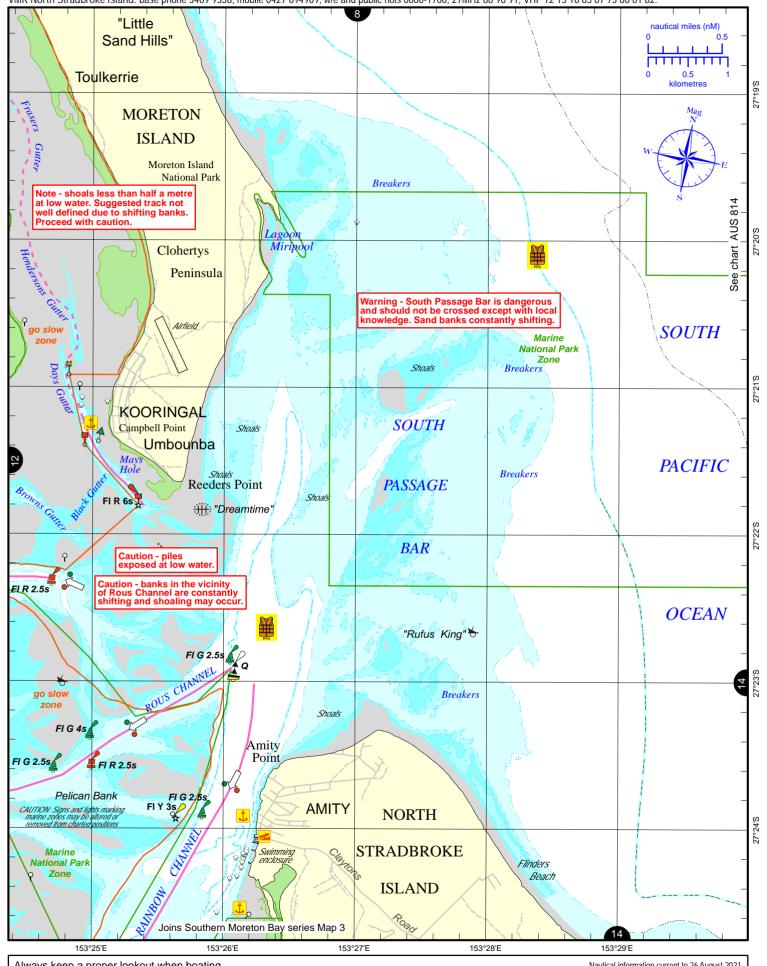
Look up and live for power and cable crossings that may not be shown on these maps due to scale or recent construction. For depth contour date information, refer to the Key Sheet for this guide. Note that depths may change following floods.

Exercise care when travelling outside suggested navigation tracks.

© Copyright The State of Queensland 2021
Queensland Department of Transport and Main Roads - Maritime Safety Queensland.
To reproduce any map within this series, see terms and conditions at Maritime Safety Queensland's website (www.msq.qld.gov.au)



VMR Raby Bay: base phone 3821 2244, mobile 0427 372830, 7 days 0500-2000, 27MHz 88 90, VHF 16 21 67 73 81, MF/HF 2524. VMR North Stradbroke Island: base phone 3409 9338, mobile 0427 694989, w/e and public hols 0600-1700, 27MHz 88 90 91, VHF 12 13 16 63 67 73 80 81 82.



Always keep a proper lookout when boating.

Nautical information current to 26 August 2021

Look up and live for power and cable crossings that may not be shown on these maps due to scale or recent construction.

For depth contour date information, refer to the Key Sheet for this guide. Note that depths may change following floods.

Exercise care when travelling outside suggested navigation tracks.

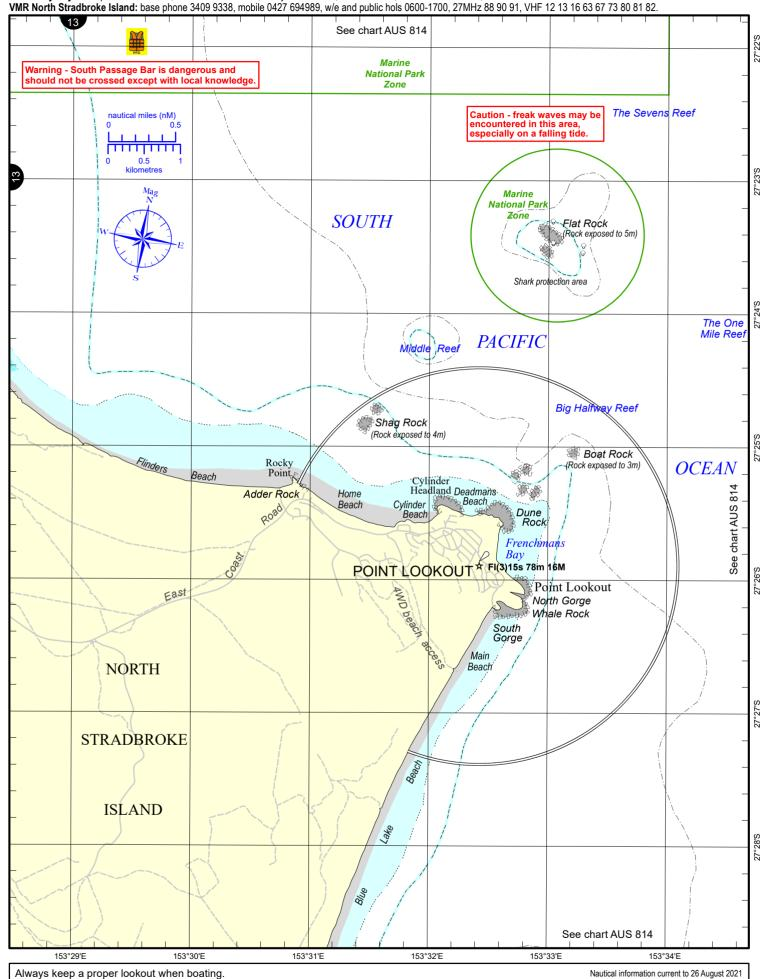
© Copyright The State of Queensland 2021

Queensland Department of Transport and Main Roads - Maritime Safety Queensland.

To reproduce any map within this series, see terms and conditions at Maritime Safety Queensland's website (www.msq.qld.gov.au)



VMR Raby Bay: base phone 3821 2244, mobile 0427 372830, 7 days 0500-2000, 27MHz 88 90, VHF 16 21 67 73 81, MF/HF 2524.



Look up and live for power and cable crossings that may not be shown on these maps due to scale or recent construction.

For depth contour date information, refer to the Key Sheet for this guide. Note that depths may change following floods.

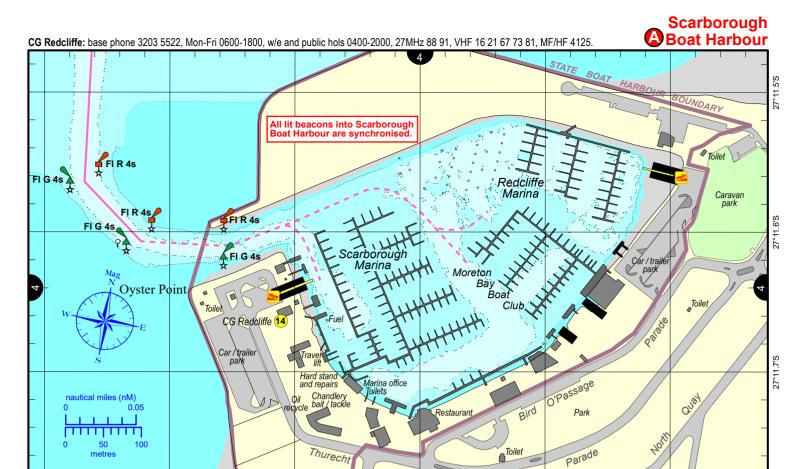
Exercise care when travelling outside suggested navigation tracks.

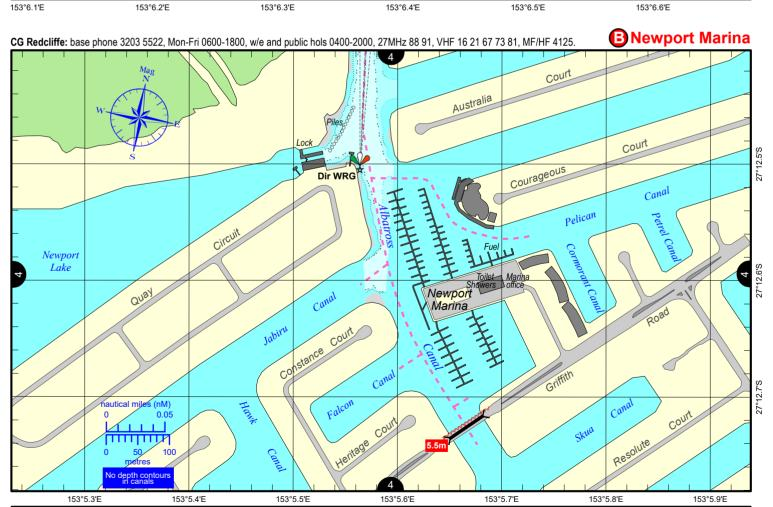
© Copyright The State of Queensland 2021

Queensland Department of Transport and Main Roads - Maritime Safety Queensland.

To reproduce any map within this series, see terms and conditions at Maritime Safety Queensland's website (www.msq.qld.gov.au)







Always keep a proper lookout when boating.

Nautical information current to 26 August 2021

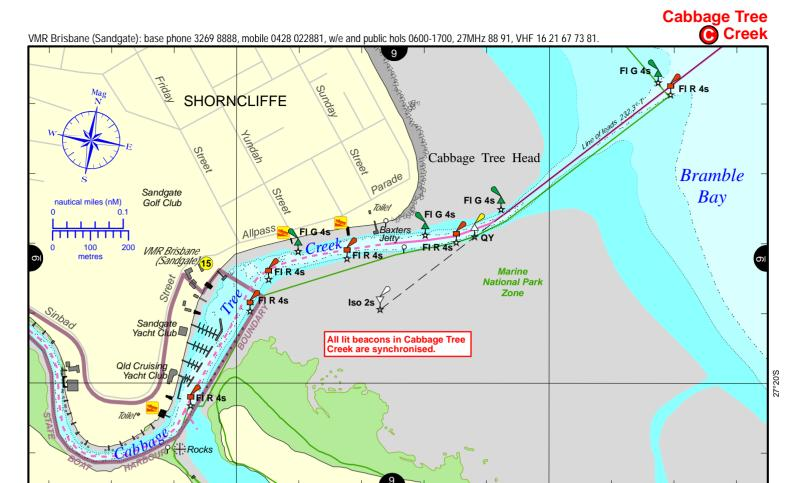
Look up and live for power and cable crossings that may not be shown on these maps due to scale or recent construction.

For depth contour date information, refer to the Key Sheet for this guide. Note that depths may change following floods.

Exercise care when travelling outside suggested navigation tracks.

© Copyright The State of Queensland 2021
Queensland Department of Transport and Main Roads - Maritime Safety Queensland.
To reproduce any map within this series, see terms and conditions at Maritime Safety Queensland's website (www.msq.qld.gov.au)





Kedron Brook Floodway VMR Brisbane (Sandgate): base phone 3269 8888, mobile 0428 022881, w/e and public hols 0600-1700, 27MHz 88 91, VHF 16 21 67 73 81. Nudgeo Park Zone Caution FI R 2.5s **Bramble** Area Bay NUDGEE Minimal depths in channel at low water **BEACH Boondall Wetlands** Restricted FI R 2.5s Park FIR 2.5s **EAGLE FARM** RESTRICTED AREA - AIRCRAFT FLIGHT ZONE Brisbane/ Airport NUDGEE re prohibited from entering an area 0.55 nM from the flight path zone and are advised not to stop if 153°6'E 153°6.5'E 153°7'E

153°5.5'E

Always keep a proper lookout when boating.

Nautical information current to 26 August 2021

Look up and live for power and cable crossings that may not be shown on these maps due to scale or recent construction. For depth contour date information, refer to the Key Sheet for this guide. Note that depths may change following floods.

Exercise care when travelling outside suggested navigation tracks.

© Copyright The State of Queensland 2021
Queensland Department of Transport and Main Roads - Maritime Safety Queensland.
To reproduce any map within this series, see terms and conditions at Maritime Safety Queensland's website (www.msq.qld.gov.au)

153°5'E

🗗 Queensland Government